Early Operational Successes of the University of Louisiana at Monroe's S-band Polarimetric Doppler Radar





Todd A. Murphy¹, Chad Entremont², Brandi Hughes³, Daniel Lamb², and Marty Mayeaux³ ¹Department of Atmospheric Science, University of Louisiana at Monroe, Monroe, LA National Weather Service, ²Jackson, MS and ³Shreveport, LA

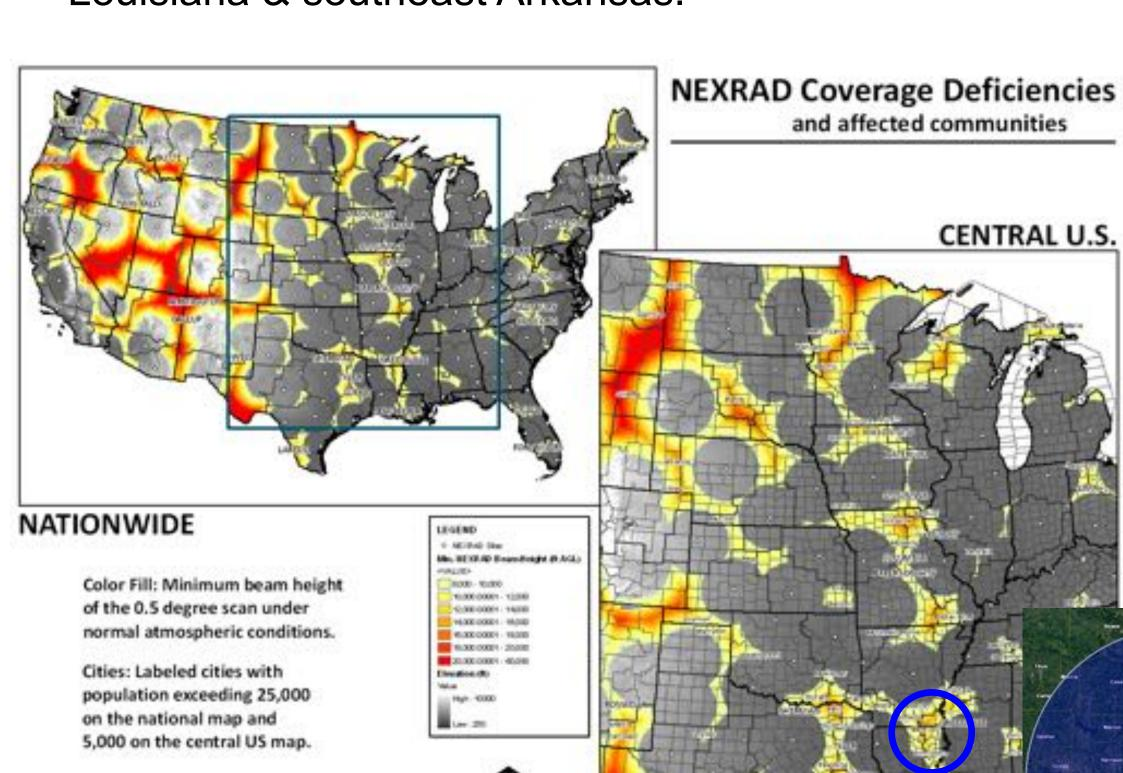
Questions or Comments? Email murphy@ulm.edu | Twitter @ULMweather

Acknowledgements

Installation of the ULM radar was funded by the Louisiana Governor's Office of Homeland Security and Emergency Preparedness (GOHSEP). This conference presentation is funded by the ULM Endowed Professorship in Geosciences

Background

- The ULM S-band polarimetric Doppler radar became operational in early October 2016
- Radar system supplied by Enterprise Electronics Corporation (EEC)
- Fills a low-level NEXRAD coverage gap in northeast Louisiana & southeast Arkansas.





Specifications

	EEC DWSR-8501S SIDPOL
Transmitter Type	Magnetron
Frequency (Wavelength)	2.950 GHz (10.162 cm @ 2.950 GHz)
Transmitter Power	850 kW (peak power)
Pulse Width	0.5, 0.8, 1.0, & 2.0 μs
Antenna Diameter	8.5 m (28 ft)
Beamwidth	0.95°
Gate Spacing	≤ 250 m

- Considered "88D equivalent."
- Standard (Z, VR, SW), polarimetric (ZDR, ϕdp , KDP, ρhv), & additional radar derived products available.
- Data archived in the CFradial format & available in the NEXRAD Level-2 format upon request

100 km range rings from

50 & 100 km range rings for

KSHV, KDGX, KPOE

Teaching, Research, & Operations

Teaching/Research

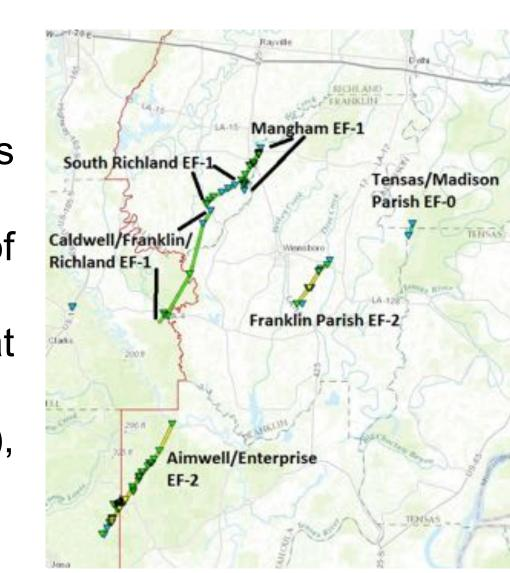
- ULM offers the only atmospheric science or meteorology undergraduate degree in LA
- Supports practical, hands-on learning in the undergraduate radar meteorology course @ ULM
- 5 student radar operating workstations added to the atmospheric science teaching laboratory
- Junior & senior students gain radar operating experience as part of standard coursework
- The radar enhances the research capability of the Atmospheric Science department
- Leverage for additional external funding opportunities & equipment acquisition; 4 active grant proposals in various stages of development or submission

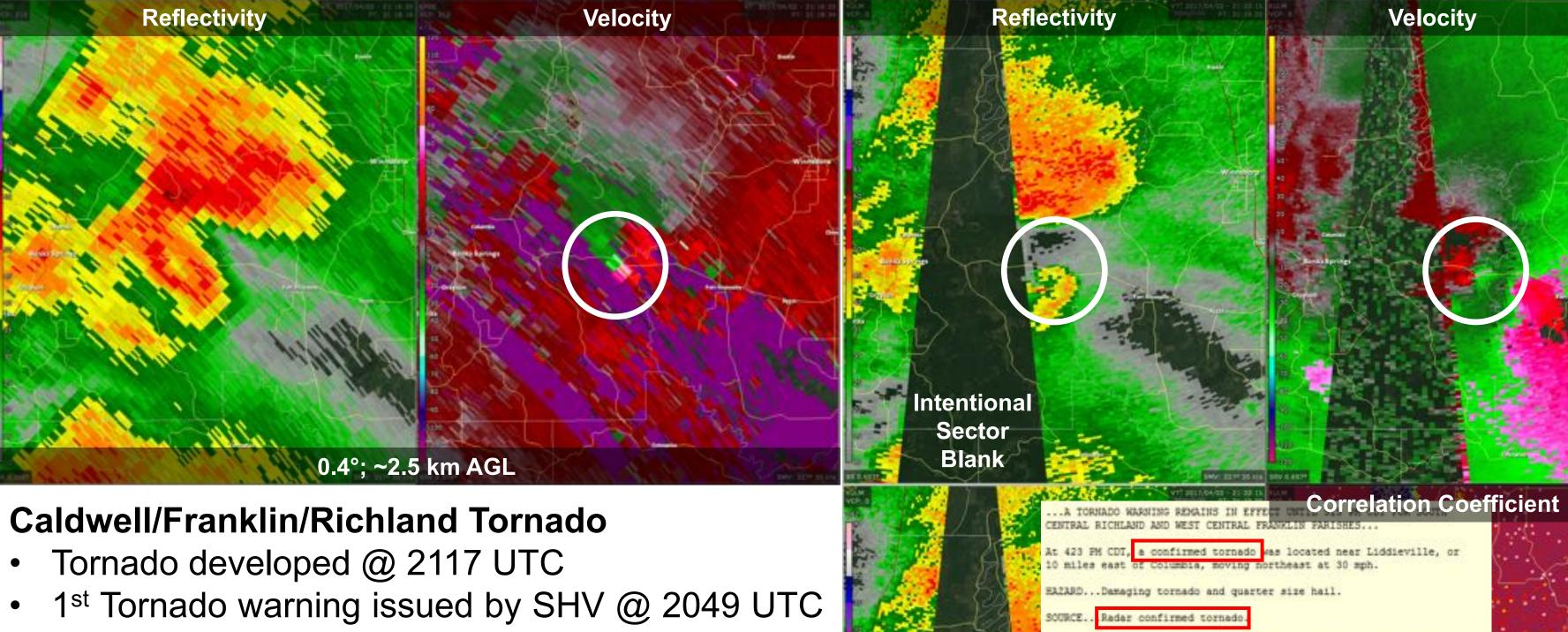
Operations:

- 24/7 operations with adaptable scan strategies; not bound by conventional NEXRAD VCPs
- Radar is monitored and/or operated by Dr. Murphy & ULM students
- NWS Shreveport, LA & Jackson, MS gained access to live data beginning late February 2017. Access is provided via a private data polling site for the GR2Analyst radar program.

Operational Success: 2 April 2017

- Supercell thunderstorms developed during the afternoon hours across portions of northeast Louisiana
- 1 EF0, 3 EF1, & 2 EF2 tornadoes developed south & southeast of Monroe, LA
- The ULM radar was the primary source for warning decisions at NWS Jackson over a 2 hour period during the afternoon
- The radar was operating in 3-tilt volumes (0.7°, 1.8°, & 3.1°), providing new updates every 56 s





based on mid-level rotation from KPOE

KPOE @ 2118 UTC

- Intentional KULM sector blank initially shields low-level data during tornado development
- TDS appears on KULM as supercell exits sector blank; TDS unclear on NEXRAD data
- Tornado warning issued by JAN @ 2118 UTC & wording enhanced @ 2123 UTC to "radar confirmed tornado" based on KULM data

KULM @ 2119 UTC

0.7°; ~0.5 km AGL

KDGX @ 2151 UTC KULM @ 2151 UTC Correlation Coefficient 0

South Richland and Mangham Tornadoes

- Same initial cell as first example; produced two additional tornadoes in Richland Parish and near Mangham, LA
- KULM indicated two concurrent TDSs for ~2 minutes; confirmed by JAN damage survey
- Mid-level rotation present on KDGX, but displaced north of actual low-level TDSs from KULM
- No TDS present on KDGX
- KULM data allowed JAN to extend tornado warnings with greater confidence than KDGX would've allowed

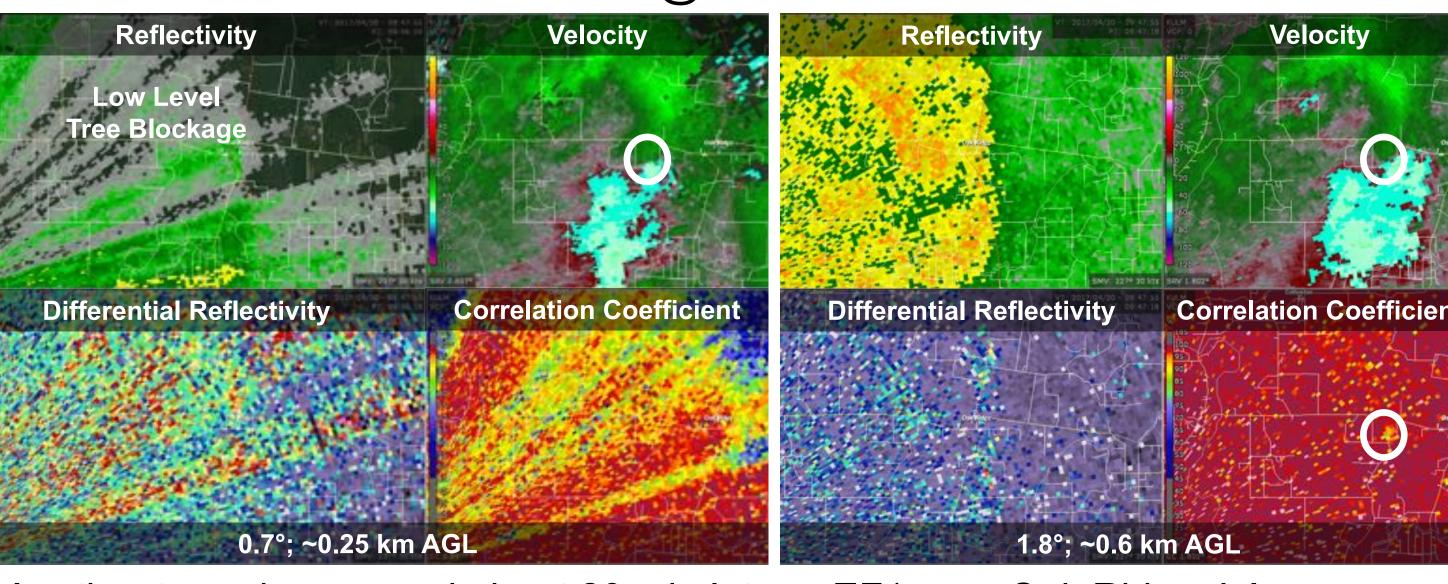
Operational Success: 30 April 2017

- 29 tornadoes occurred in the JAN CWA associated an early morning QLCS; most were > 100 km distance from KULM
- Right: Brief TDS on KULM at far eastern edge SHV CWA within Sage Wildlife Russell Management Area; no public damage reports and no official survey

KULM @ 0929 UTC


0.7°; ~0.15 km AGL

KULM @ 0947 UTC



- Another tornado occurred about 20 min later EF1 near Oak Ridge, LA
- Would've been unwarned and likely not surveyed (no public damage reports) without KULM data

Operational Success: 21 January 2017



Live data not available, however, KULM data provided after the event prompted a damage survey which confirmed an EF-1 tornado in Morehouse Parish

Summary

- The polarimetric S-band Doppler weather radar at ULM has been incorporated into operations at NWS Shreveport and Jackson
- Its value was proved during an active Spring 2017 severe weather season in the ArkLaMiss, where it was used extensively to protect lives and property
- At least 5 "extra" tornadoes surveyed by NWS Jackson that may not have otherwise been surveyed (no damage reports; no tornado indication on NEXRAD; TDS on KULM)
- Future research will include testing novel scan strategies with NWS meteorologists and improved precipitation estimation
- Outstanding issues: Data availability in AWIPS-II and inclusion in MRMS